Mgarr & Zebbiegh

Planning Control Applications

PC Number: PC 98/18

Proposal: To identify scheme layout. Zone to be designated as residential.

Maximum building heights to be set at 16.3 metres.

Location: Site between, Triq San Filippu & Triq San Pawl, Mgarr, Malta

Architect: Sebastian Grima

Applicant: Nazzareno Vella

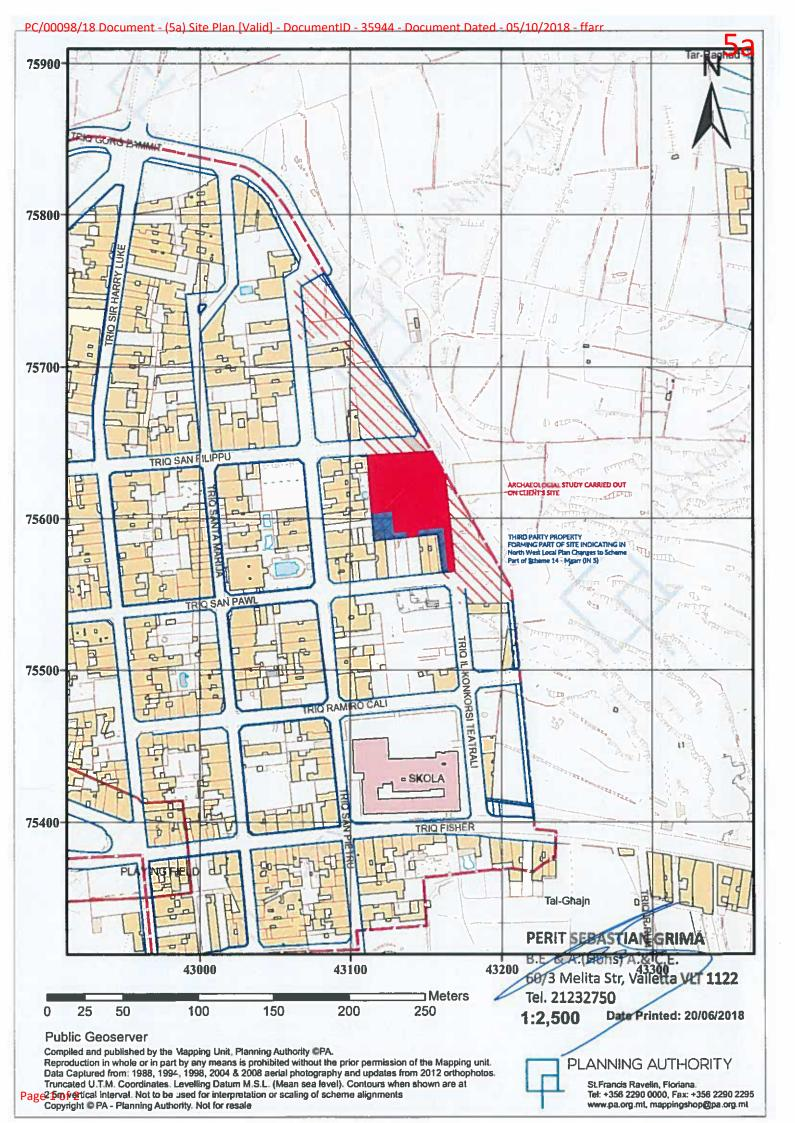
Date of Endorsement: 25th March 2020

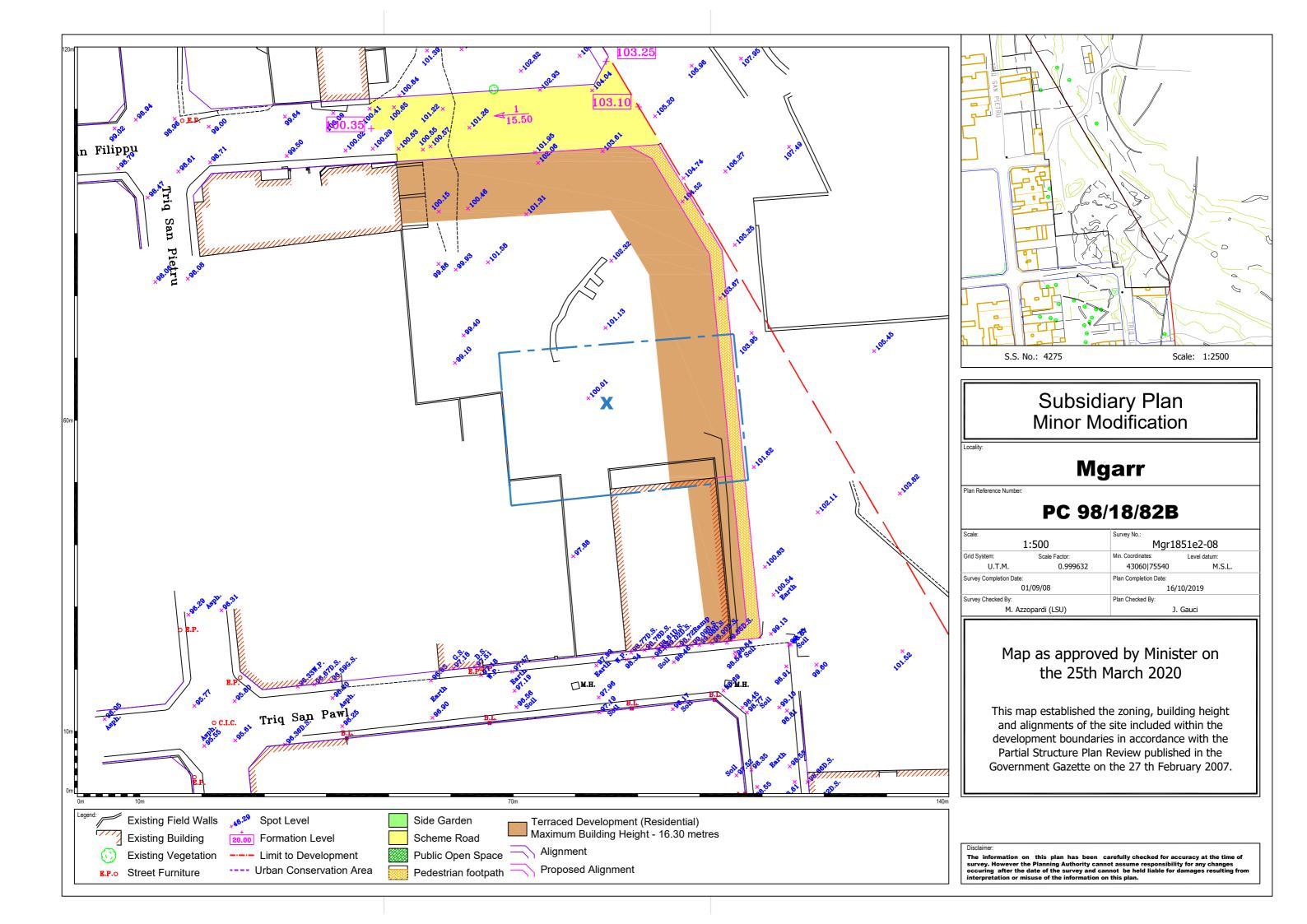
Drawing Numbers: PC 98/18/5A/82B.

Conditions:

1. Land is zoned for residential land use following policy NWUS 03 of the NWLP (2006).

- The building heights for the area shall not exceed the maximum limits indicated on Map PC 98/18/82B.
- 3. A 2-metre public pedestrian footpath completely within the Development Zone is required along the frontages facing ODZ.
- 4. A 1.2m boundary walls on the edge of scheme located totally within the Development Zone excluding the cart-ruts protection zone and its buffer zone should be constructed in traditional random rubble (sejjiegħ), avoiding ashlar walls and walls faced/clad in rubble.
- 5. Any development on segment X which does not include frontage on public road shall still provide parking with access from either Triq San Filippo or Triq San Pawl.
- Special attention shall be given to the design of building elevations on the pedestrian footpath. The elevation design must consider the scale, balance and character of the entire elevation overlooking the ODZ.
- 7. An underground storm drain water easement and all necessary services shall be constructed under the pedestrian passageway at the expense of the developer.
- 8. Site shall not be subject to Floor Area Ratio Planning considerations.
- Detailed development proposals shall be subject to any legal third-party access rights through or to the site.
- 10. PC Zoning Application Fees are to be settled by applicants as per LN356/10 at the Development Planning Application (DPA) stage.





PC Number: PC 0031/16

Proposal: To identify scheme layout. Zone to be designated as residential.

Maximum building heights to be set at 16.3 metres.

Location: Site at Tar-Raghad, Triq San Filippu, Triq San Pietru, Triq Il-Konkors

Teatrali, Mgarr, Malta

Architect: Dr. Robert Musumeci, A&CE

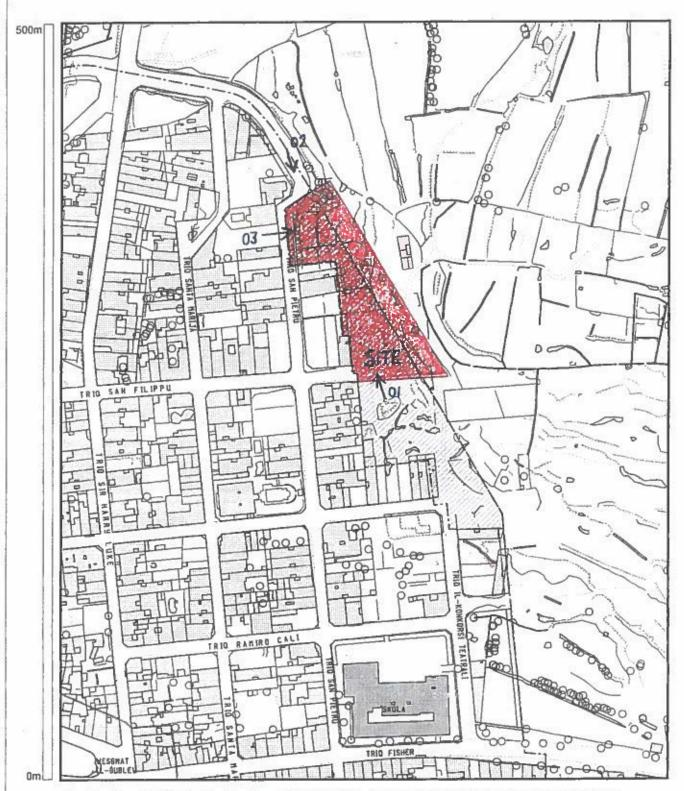
Applicant: Mr. Bernard Vella

Date of Endorsement: 21st February 2018

Conditions:

Following EC meeting held 24th July 2017, PC 31/16/116B is recommended for approval subject to the following conditions;

- 1. Land is zoned for residential land use following policy NWUS 03 of the NWLP (2006).
- 2. The building heights for the area shall not exceed the maximum limits indicated on Map PC 31/16/116B.
- 3. A 2 metre public pedestrian passageway located totally within the development zone is required along the frontages facing ODZ.
- 4. A 1.2m Boundary walls at edge of scheme should be constructed in traditional random rubble (sejjiegħ), avoiding ashlar walls and walls faced/clad in rubble.
- 5. The façades overlooking the pedestrian passage access should be compatible with the overall building design and treated architecturally to avoid blank walls and monotonous elevation design.
- 6. An underground storm drain water easement and all necessary services shall be constructed under the pedestrian passageway at the expense of the developer.
- 7. Site shall not be subject to Floor Area Ratio Planning considerations.
- 8. Detailed development proposals shall be subject to any legal third party access rights through or to the site.
- 9. PC Zoning Application Fees are to be settled by applicants as per LN356/10 as amended at the Development Planning Application (DPA) stage.



Min Easting 42915.91, Min Northing 75378.62, Max Easting 43315.91, Max Northing 75878.62

0m

400m

MEPA - www.mepa.org.mt

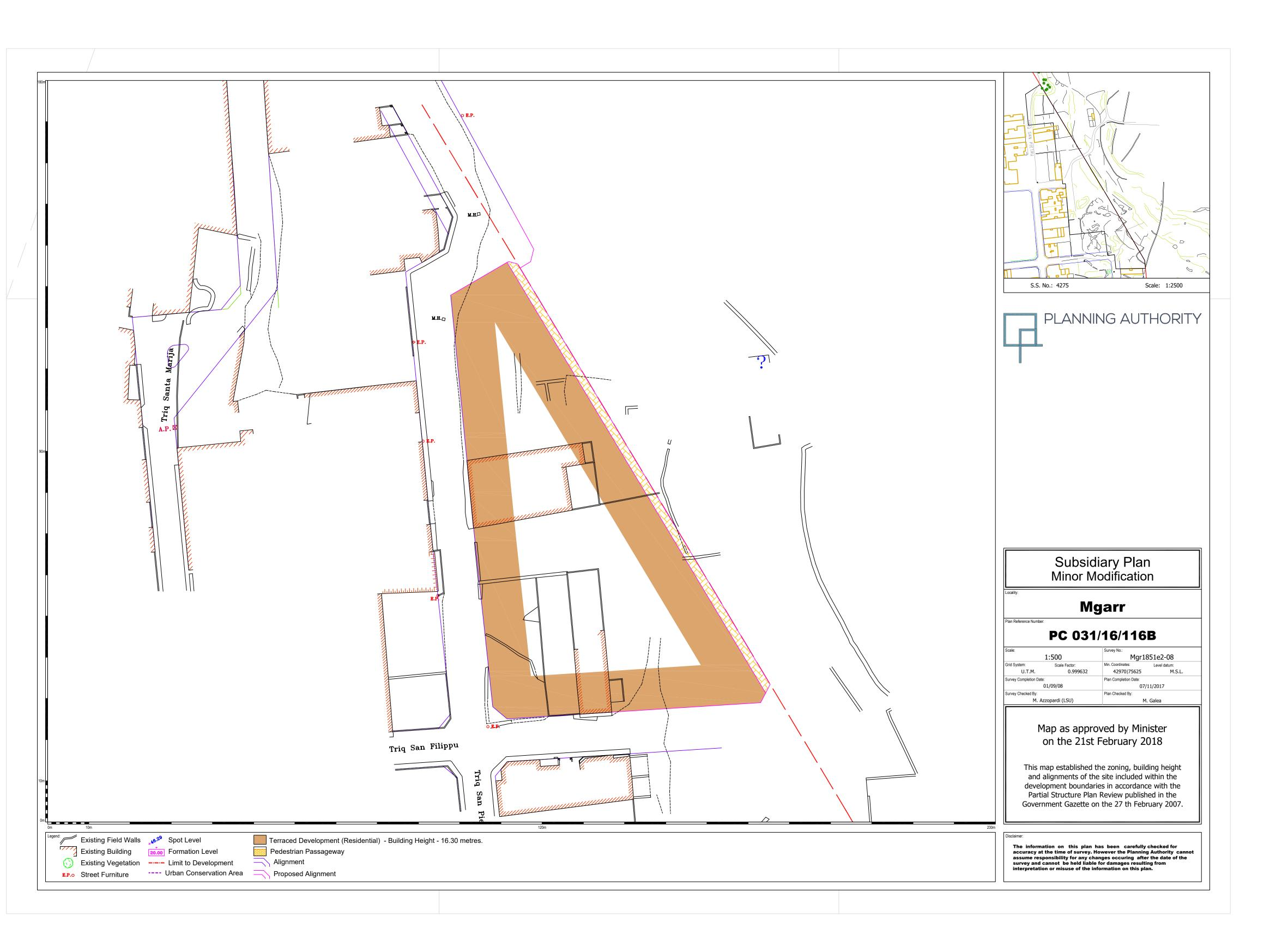
St. Francis Ravelin Floriana FRN 1230, Malta PO Box 200, Marsa MRS 1000, Malta Tel: +356 2290 0000 Fax: +356 22902295

Site Plan, Scale 1:2500

Printed on: Thursday, December 18, 2014

Robert Musumeci
L.B. Dip. Not. Pub. B.E.&A.(Hons)
So. (Conservation Tech.) Eur. Ing. Perit





PC Number: PC 0009/08

Proposal: To identify scheme - 3 floors and a penthouse

Location: Site at Triq Ras Il-Gebel, Mgarr Malta.

Architect: Dr. Perit Robert Musumeci A&CE

Applicant: Mr. Philip Vella

Date of Endorsement: 24th April, 2017.

Conditions:

The proposal on drawing PC 09/08/66B was Approved with the following conditions:

- 1. Land is zoned for residential land use following policy NWUS 03 of the NWLP (2006).
- 2. The building height limitation for plot A should not exceed 12.30 metres and a receded floor as per drawing PC 09/08/66B.
- 3. The building height limitation for plot B should not exceed 16.30 metres and a receded floor as per drawing PC 09/08/66B.
- 4. Site shall not be subject to Floor Area Ratio Planning considerations.
- 5. The south facing facade shall be treated architecturally to avoid blank walls.
- 6. The side garden shall be soft landscaped to provide a more visually appealing development.
- 7. No vehicular access shall be allowed on the side garden.
- 8. An underground storm drain water easement linking Triq il-Gebel with Triq il-Gnien id-Dwieli shall be constructed at the expense of the developer. The easement shall be constructed under the side garden, following the existing passage way.
- 9. No works or development shall take place until the easement is in place.
- 10. Any Boundary walls which will constitute the development zone boundary should be constructed in traditional random rubble (sejjiegħ), and its height shall be limited to not more than 0.8 metres above the finished street level. Any exposed foundations facing the surrounding rural land shall be faced in random rubble (sejjiegħ).
- 11. PC Zoning Application Fees are to be settled by applicants as per LN356/10 at the Development Planning Application (DPA) stage.

500m lwieli Min Easting = 44144.47, Min Northing = 75124.87, Max Easting = 44544.47, Max Northing = 75625.36

0m

400m

MEPA

www.mepa.org.mt

Zebbisgh

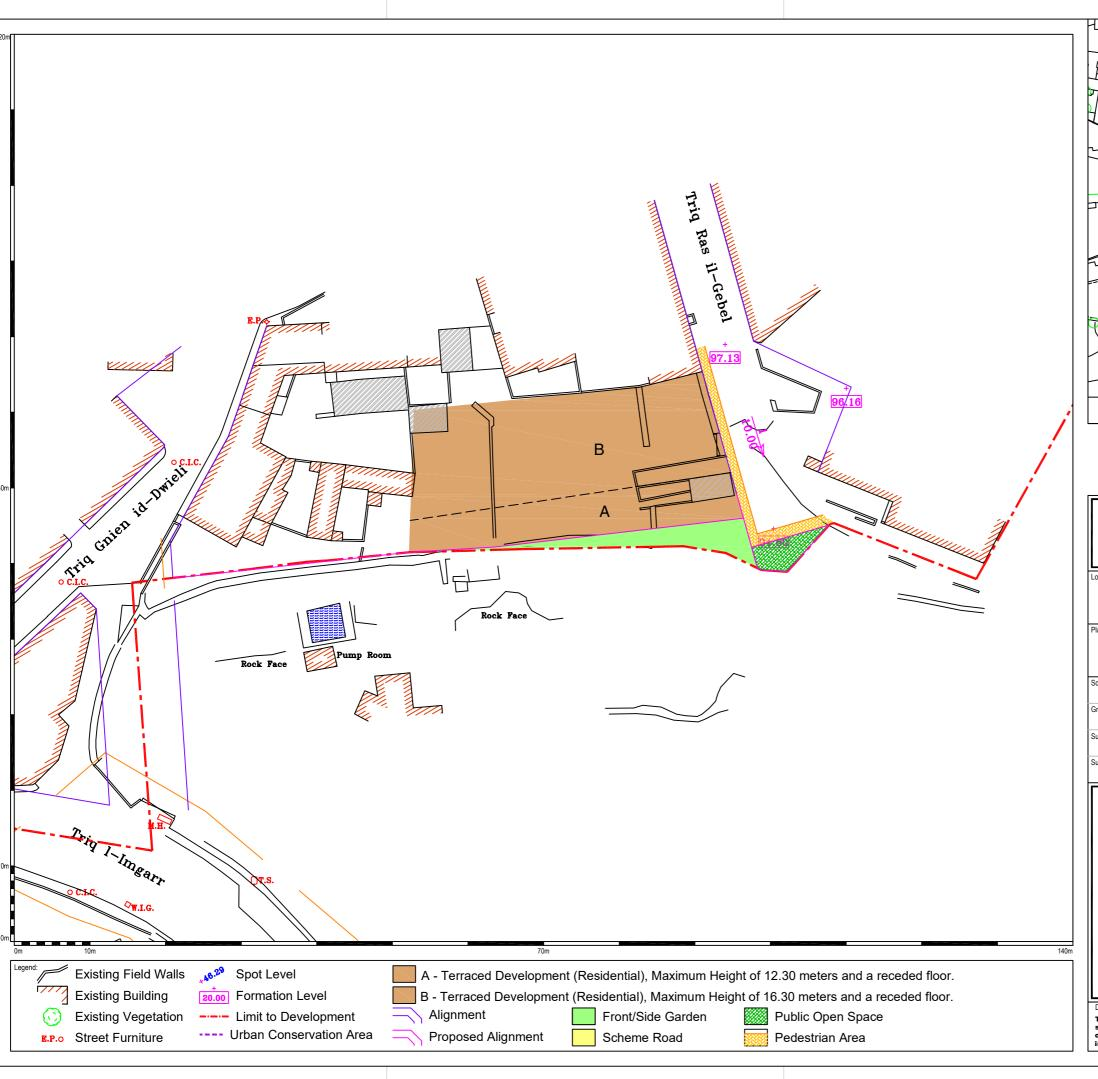
St. Francis Ravelin Floriana PO Box 200, Valletta. Malta Tel: +356 240976 Fax: +356 224846

Not to be used for interpretation or scaling of scheme alignments architect & civil engineers

Joseph Bondin p. F.&A (Hons). A&C.E

3, Triq in-Naqqay Vosta MST 03, Malta TeVFax: 2141 871 21 30886 Copyright @ Malta. Not for resale.

Mob: 7949 0777







PLANNING AUTHORITY

Locality:

Mgarr

Plan Reference Number:

PC 09/08/66B

Scale:		Survey No.:	
1:500		Mgr0859e4-10	
Grid System:	Scale Factor:	Min. Coordinates:	_evel datum:
U.T.M.	0.999632	44240 75300	M.S.L.
Survey Completion Date:		Plan Completion Date:	
14/12/2007		15/11/2016	
Survey Checked By:		Plan Checked By:	
M. Azzopardi (LSU)		M. Galea	

Map as approved by Minister on the 25th April 2017

This map established the zoning, building height and alignments of the site included within the development boundaries in accordance with the Partial Structure Plan Review published in the Government Gazette on the 27 th February 2007.

Disclaimer:

e information on this plan has been carefully checked for accuracy at the time of rvey. However the Planning Authority cannot assume responsibility for any changes curing after the date of the survey and cannot be held liable for damages resulting from erpretation or misuse of the information on this plan. **PC Number:** PC 0094/07

Proposal: To establish (a) road alignment in line with Draft Local Plan, (b) zoning

conditions as Terraced Development (Residential Area), (c) building height at

3 floors plus 3 courses basement.

Location: Site at Triq il-Papa Piju XII, Mgarr, Malta.

Architect: MEPA

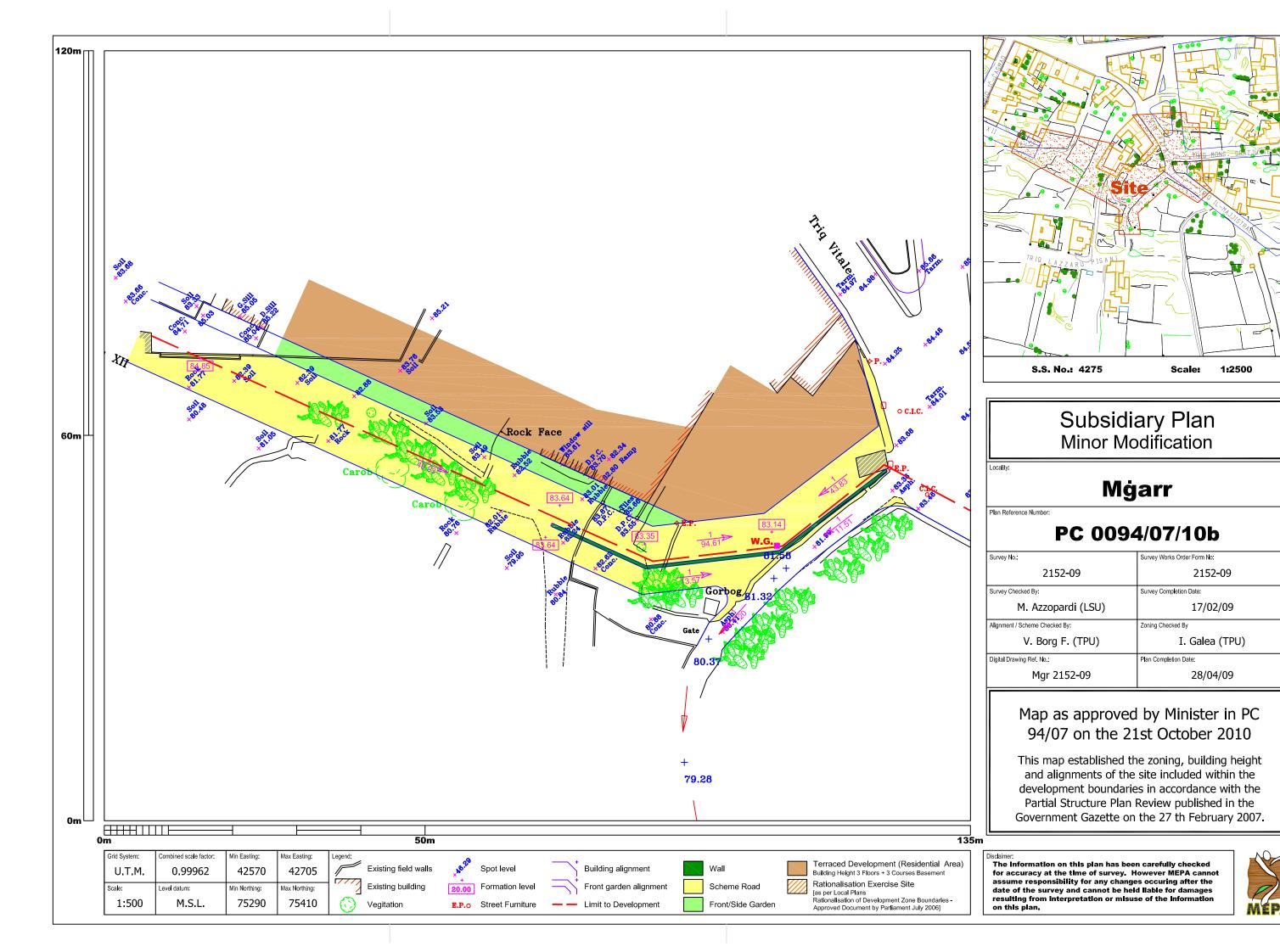
Applicant: MEPA

Date of Endorsement: 21st October, 2011.

Conditions:

Site is zoned for terraced residential development subject to conditions in NWUS 3 in the NWIP

- 2 Maximum height limitation is 3 floors + 3 courses basement.
- 3 No semi-basements are allowed on this site.
- 4 Site shall not be subject to Floor Area Ratio (FAR) planning considerations.
- 5 Detailed development proposals shall be subject to legal third party rights, including those related to access through or to the site.



PC Number: PC 0087/07

Proposal: To establish (a) road alignment following existing commitments and side

gardens, (b) zoning conditions as Terraced Development (Residential Area),

(c) building height at 2 floors.

Location: Site at Triq Gammari Camilleri and Triq Mons Orazju Vella, Mgarr.

Architect: MEPA

Applicant: MEPA

Date of Endorsement: 13th October, 2008.

Conditions: N/A

